VNY Vision Study

Citizen's Advisory Council February 7, 2023



Team Los Angeles World Airports (LAWA)



Presentation Overview

- Commitment to VNY Airport
- VNY Airport Background & Features
- VNY Vision Study
- Current VNY Plans
- Timeline & Next Steps



Commitment to VNY Airport











VNY Airport Community and Education





VNY Airport Background

- 1928 VNY was born as Metropolitan Airport by a small group of citizens
- VNY is a General Aviation airport dedicated to noncommercial air travel
- Owned and operated by Los Angeles World Airports (City of Los Angeles)
- Located within CD 6 and surrounded by Lake Balboa, Reseda, Van Nuys, and North Hills





VNY Airport Features









- Two parallel runways
- More than 200 businesses are located on the 730-acre airport
- Contributes more than \$2 billion each year to the Southern California economy
- Provides a base/maintenance facilities for fire, police, air ambulance, search and rescue, and news media aircraft that serve the region
- Offers Flyaway bus service to LAX
- Features Public Observation Area



Why is the VNY Vision Study Important?

LAWA is developing a Vision Study that will assess current land use & frame future land use.



- The last comprehensive, long-range planning effort for VNY dates back to the 1990s.
- City's Community Plan updates are underway by City Planning -- LAWA will provide the Vision Study to City Planning.
- The Van Nuys Airport Association and VNY Citizens Advisory Council have requested a review of the current Airport Plan.
- Recent Council Motions reinforced the need for a Study.



What is the VNY Vision Study?

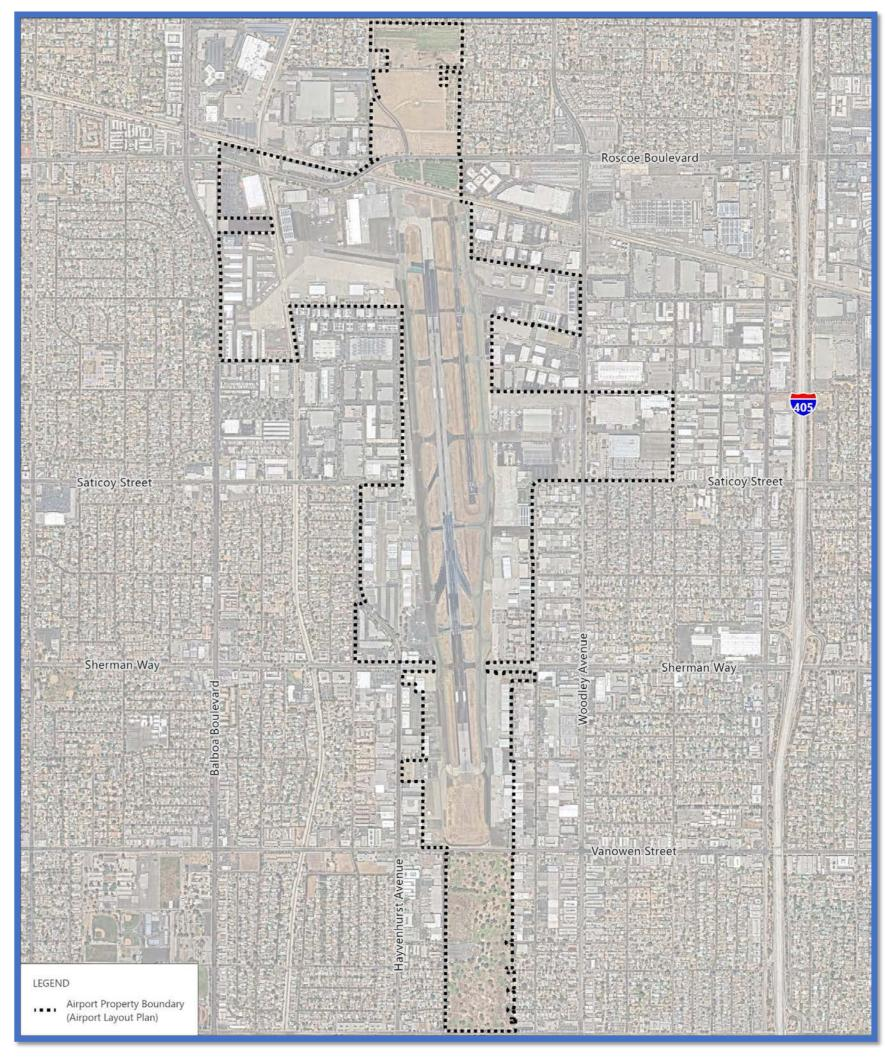
The Vision Study is a first step in providing information on what land uses might change & will inform future development.

The Vision Study will:

- Include stakeholder outreach.
- Contribute to City's plan updates.
- Consist of various analyses and data gathering.
- Explore several alternatives/uses for the future land use.

The VNY Vision Study is not a Master Plan.





Current VNY Plans

Community Plans

Reseda – West Van Nuys

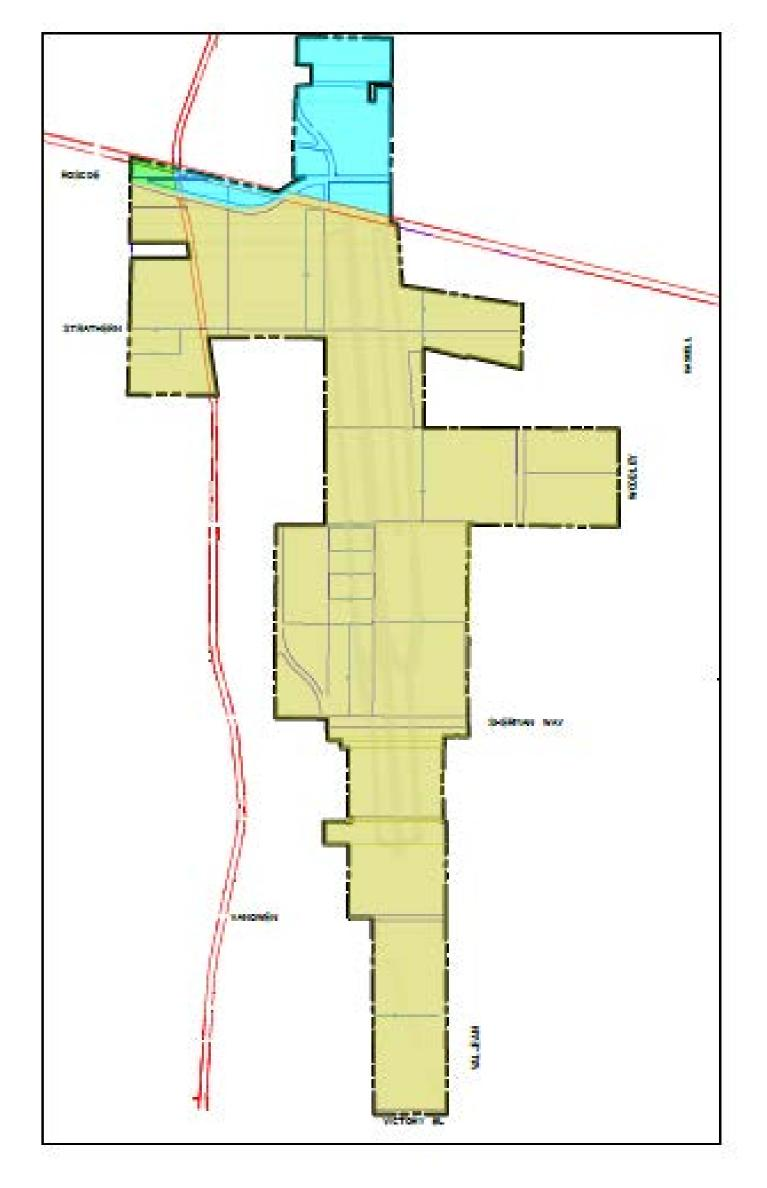
Northridge

Mission Hills – Panorama – North Hills



Overlays (i.e. Specific Plan)

2006 Van Nuys Airport Plan





Stakeholders













Van Nuys Airport Citizens Advisory Council













Timeline

WE ARE HERE

NEXT STEPS WITH LACP















Project Initiation
Data Collection &
Inventory of
Existing
Conditions

Introduction & Listening

Consult &
Share
Vision Study
Land Use
Alternatives

Select Vision
Study Preferred
Land Use
Alternative

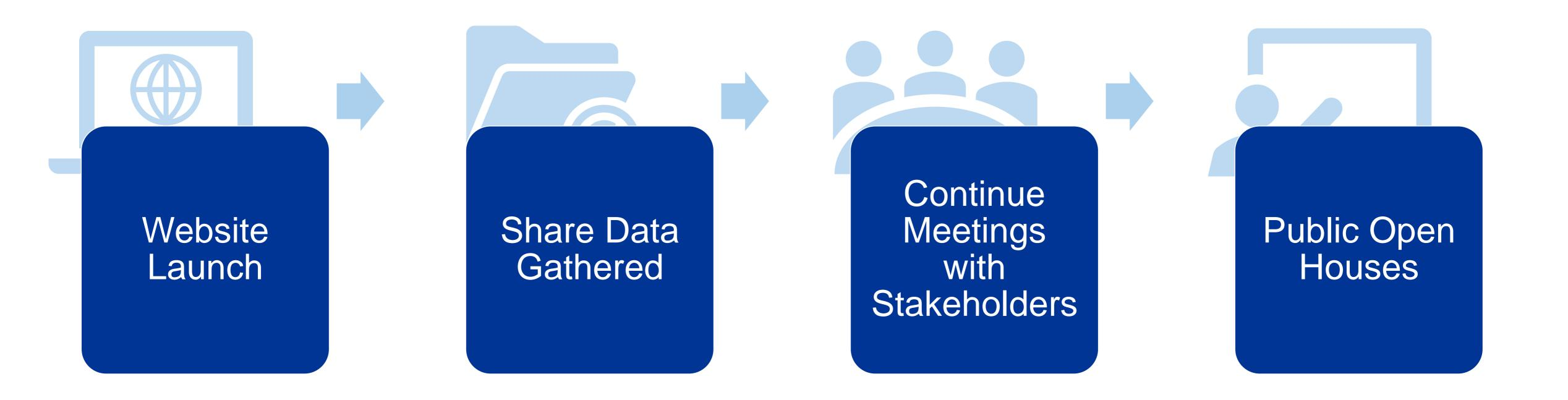
Continue
Collaboration with
Los Angeles City
Planning to Draft
VNY Specific Plan
and/or other
Planning Tools

Consult & Share

Finalize & Adopt
VNY Specific
Plan and/or other
Planning Tools



Next Steps





Contact Information





Visit our webpage at iflyvny.com/vision-study



QUESTIONS

